If you would like to find out more	
England	https://www.bbc.co.uk/programmes/p07ycdt6
Scotland	https://www.bbc.co.uk/programmes/p07ycd6h
Wales	https://www.youtube.com/watch?v=cYd9btNThWU
Northern Ireland	https://www.youtube.com/watch?v=_kKQ5j9fgcE

### Sticky Knowledge

- I know the 7 continents are Europe, Asia, Africa, Australasia, North America, South America and Antarctica
- I know the 7 oceans of the world are Atlantic Ocean, Pacific Ocean, Indian Ocean, Southern Ocean, Arctic Ocean
- Kenya is a country in the continent of Africa
- · Kenya is named after its highest mountain, Mount Kenya.
- The capital of Kenya is Nairobi.
- The Tana river is the longest river in Kenya.
- The largest lake in the world, Lake Victoria is partly in Kenya. It is also in Tanzania and Uganda.
- Kenya lies on the equator. The climate is hot, sunny and dry for most of the year. Mount Kenya is high enough to be covered in snow all vear around.
- Kenya has over 50 national parks and game reserves. Millions of tourists visit the famous Maasai Mara national Reserve to see the amazing animals

• The Big 5 are elephant, rhinoceros, lion, leopard and African buffalo.

Concept: Place Knowledge Subject: Geography Topic: Would you rather live in England or Kenya? Y1/2

### Online Activities (videos, games, facts and activities)

https://www.youtube.com/watch?v=Wg-pFtvsvmo

https://www.bbc.co.uk/programmes/p0114nj6

https://www.bbc.co.uk/iplayer/episode/b08g6r5p/go-jettersseries-1-46-maasai-mara-national-park-kenya


### Activities you could do at home

- Make an mask of your favourite African animal.
- In the supermarket, find as many different foods as you can from Africa and take photos of them.
- Look at African bead work and have a go at making your own bead jewellery.





### Books you may like to read


















If you would like to find out more	
United Kingdom	https://www.bbc.co.uk/teach/class-clips-video/geography-ks1ks2-the-united-kingdom/zhtgrj6  https://www.bbc.co.uk/bitesize/topics/zyhp34j/articles/z4v3jhv
What can you find at the beach?	https://www.youtube.com/watch?v=zgHORD 2iYro

### Sticky Knowledge

- The 4 countries that make up the UK are England, Scotland, Wales and Northern Ireland.
- The capital of England is London; the capital of Scotland is Edinburgh; the capital of Wales is Cardiff and the capital of Northern Ireland is Belfast.
- I can name a landmark for each capital city in the UK
- The seas that surround the UK are North Sea,
   English Channel, Irish Sea and the Atlantic Ocean.
- The coast is where land meets the sea.

Subject: Geography Concept: Locational Information Topic: Do we like to be beside the seaside? Y1/2

### Online Activities (videos, games, facts and activities)


https://www.bbc.co.uk/cbeebies/games/cbeebies-beach-party-game


https://www.bbc.co.uk/cbbc/quizzes/bp-do-you-know-your-seaside-critters


### Activities you could do at home


- Build a junk model lighthouse
- Visit the seaside.
- Research what you would find in a rock pool.


### Books you may like to read




















# Antarctica https://www.bbc.co.uk/bitesize/topics/zyhp34j /articles/zjg46v4 https://www.bbc.co.uk/iplayer/episode/m000 86jq/go-jetters-series-3-7-go-jetter-heroespolar-explorers https://www.youtube.com/watch?v=X3uT89x oKuc

### Sticky Knowledge

- I can locate the 7 continents of the world on a map Europe, Asia, Africa, North America, South America, Australasia and Antarctica.
- I can locate the 5 oceans of the world on a map Atlantic Ocean, Pacific Ocean, Indian Ocean, Southern Ocean, Artic Ocean
- I know that the equator is an imaginary line that runs across the centre of the world.
- I know that the closer to the equator a country is, the hotter the climate. The further away from the equator you travel the colder the climate
- I know where the North and South Poles are.
- I know that Antarctica is a desert not because it is hot but because it hardly ever rains





Subject: Geography Concept: Human and Physical Topic: Can a penguin live at the Equator? Y1/2

### Online Activities (videos, games, facts and activities)

https://www.bbc.co.uk/programmes/m000qqsj

https://www.bbc.co.uk/iplayer/episode/m00086jq/go-jetters-

series-3-7-go-jetter-heroes-polar-explorers

https://www.educationquizzes.com/ks1/science/living-things-animal-habitats/


### Activities you could do at home

- Draw a picture showing what you would wear in the different seasons.
- Draw a picture of an emperor penguin
- What would your Antarctic home be like? Draw a picture.


## Books you may like to read













### Places you could visit in Sheffield

Weston Park Museum

Millennium Gallery

Winter Gardens

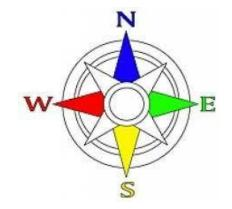
Subject: Geography

### Sticky Knowledge

- I know the directions of North, East, South and West on a compass.
- I know my right and left
- I know my full home address, including the post code
- I know that I live in Sheffield, which is a city in England.
- I can give directions using the correct vocabulary
- I know that a map gives a bird's eye view of an area
- I can name features of the local area around school

Concept: Skills and Fieldwork

Topic: Mapping the local area Y1/2






### Online Activities (videos, games, facts and activities)

https://pbskids.org/peg/games/hungry-pirates/ https://www.youtube.com/watch?v=f2I81 BFb-s

# Books you may like to read







### Activities you could do at home

- Draw an aerial view picture of your home and garden.
- Give someone in your home directions from your bedroom to the kitchen using the correct vocabulary.
- Make some homemade Yorkshire puddings and post a picture on Dojo.
- Practise saying your address including the postcode.
- Go for a ride on the tram into Sheffield and look at how your surroundings change.

